# Perspective and Research Concept note to Asia Hub Collaboration



Land Development Department, Thailand

Date: 7 September 2023

# Assessment of some land degradation indicator impact to balance of food and energy sources of Cassava production in Thailand



**Concept Note : Land Development Department** 

**Presenter : Dr. Sasirin Srisomkiew** 

Agricultural Research Officer, Professional Level Research and Development for Land Management Division

#### Dr. Nuanjun Chaba

Expert of Soil Biotechnology Soil Biotechnology Division



# Background

**Cassava** is one of the crops that is suggested as the best raw material for ethanol production, simply turned into dried chips. The chips with extended shelf life can be stored and distributed to the ethanol industry when required (*Fathima et al., 2022*).

**Thailand** is the **3rd largest** cassava growing area in the world after **Nigeria** and **Brazil**. In addition, Thailand is the **world's number one exporter** of cassava products. Therefore, domestic demand for cassava tends to increase both in the food industry and demand to produce ethanol.







# **Problem Statement**

Several published papers showed that longterm cassava cultivation leads to soil erosion & land degradation because cassava in Thailand is always grown on low fertility sandy soils without any soil improvement or soil and water conservation.

**Cassava** uptakes large amounts of soil nutrients such as nitrogen (N), phosphorus (P), and potassium (K) from the soil (*Howeler, 1991, Sumithra et al., 2013*).

**Therefore**, soil fertility information and soil nutrient statuses are essential for increasing cassava production and achieving sustainable land management (SLM).



# **Sub Project:** The application of deep learning and RS data to assess soil salinity distribution and suitable land management approaches for increasing cassava production in Maha Sarakham Province

#### **Researchers:**

Dr. Sasirin Srisomkiew, Land Use Planning and Policy Division, LDD
Ms. Raviya Thongyon, Soil Resources Survey and Research Division, LDD
Mr. Wilailak Sunsangjaroen, Soil Resources Survey and Research Division, LDD



**Remote sensing (RS) data** have been widely used for **digital mapping** of both physical and chemical soil properties that provide new opportunities to improve soil information systems. **The satellite images** can quickly and accurately extract **soil environmental factors**, which reduce the laboratory work and field surveys that can solve the problems of time and costconsuming processes.

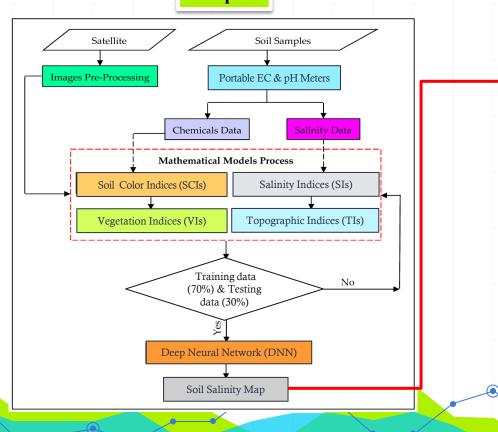
# **Objectives**

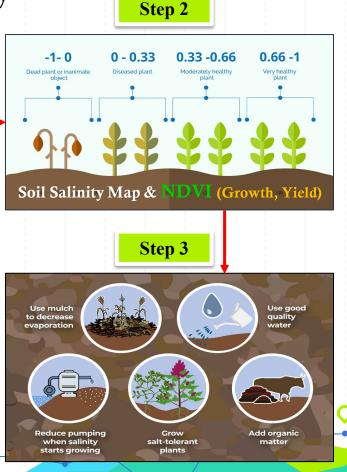
1. To apply digital soil mapping (DSM) technique to assess soil salinity distribution in Maha Sarakham Province by using related soil & environmental factors.

2. To determine the relationship between soil salinity and plant health status and yield of cassava. 3. To determine suitable land management approaches to increase cassava productivity and reduce land degradation in the future.

# Methodology

Step 1





# Materials

Soil Direct EC/ °C Tester





#### Horiba Laquatwin EC 33



Soil pH – Moisture Meter



# **Soil Sampling**







# **Measuring Plant Growth**



# **Interview Farmers**



# Expected outputs

**1.** The digital map of soil salinity in this research was developed using soil indicators and environmental variables derived from spectral indices and topographical indices at the **provincial level**. This allows for a more accurate determination of the soil salinity distribution which is an agricultural constraint.

**2. The relationship** between **plant health information** (at an appropriate time) and **yield of cassava** with **soil salinity**. It can be used as basic information to find suitable soil/land management approaches in each area to increase the yield of cassava in the future.

**3. This information** is important for **sustainable land management** and helps **reduce land degradation** in Maha Sarakham Province, helping farmers increase the potential of their land for cassava production.

# Duration and budget

Research duration: 2566 (1 years)

# Sub Project : Assessment and monitoring changes of soil nutrients in Cassava plantation in the Maha Sarakham province

#### **Researchers:**

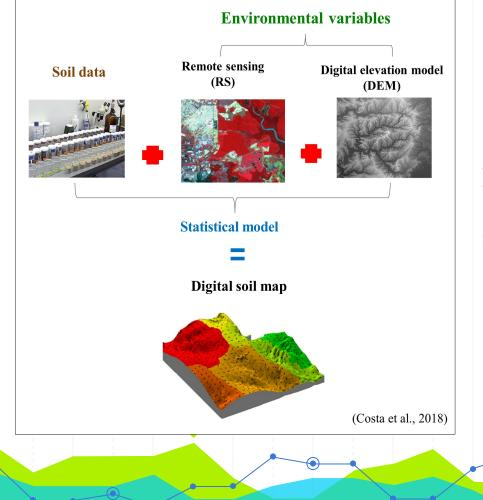
1. Dr. Sasirin Srisomkiew, Land Use Planning and Policy Division, LDD

2. Ms. Somjit Lertdisayawan, Land Use Planning and Policy Division, LDD

3. Ms. Tanomkwan Tipwong, Research and Development for Land Management Division, LDD



**Presently**, many countries have adopted **digital soil mapping (DSM) techniques** to estimate soil properties and create high-resolution soil maps. The DSM was designed to overcome the limitations found in the conventional soil mapping (CSM) approach, where soil data were rarely revised because of the **costly and time-consuming processes** involved in generating the soil maps (*Fathololoumi et al., 2020*).



# **Digital Soil Mapping (DSM)**

**DSM** technique can predict spatial soil information using statistical models built on the interrelationship between soil properties and environmental variables derived mostly from digital elevation models (DEM) and remote sensing (RS) data (*Song et al., 2020*).

**Digital soil maps** will be useful information for effective soil management in the area. This will save a lot of time, budget and human resources for creating the **soil nutrient map**.

15

# **Objectives**

1. To identify the important **spectral & topographic** indices for predicting various soil properties. 2. To create the digital soil maps of various soil properties using the machine learning (ML) model.

3. To assess the soil nutrient level in the Maha Sarakham province of Thailand.

# Expected outputs



- **1.** The digital soil maps can provide important information for indicating the soil nutrients level in the Maha Sarakham province.
- **2. Soil information** for decision-making support to improve soil nutrients and monitor soil conditions for long-term trends.
- **3. Soil information** from these digital maps can assist land users to determine the extent of crop nutrient deficiencies in their farmlands and use suitable soil management to improve the soil nutrients.

# **Duration and budget**

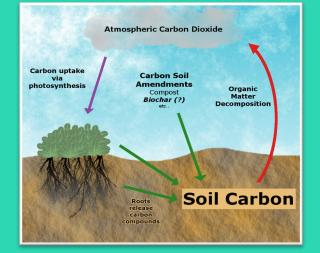


Research duration: 2566 – 2568 (3 years)

# Sub Project : Assessment and monitoring changes of soil organic carbon sequestration and GHG emissions in the cassava plantations of Maha Sarakham province

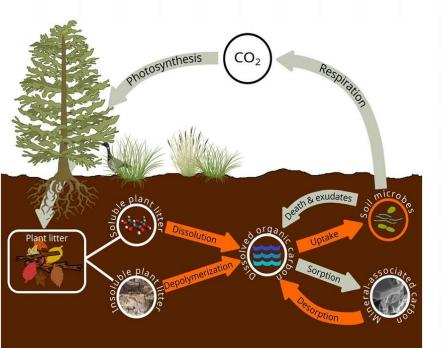
**Researchers:** 

1. Mr. Wattana Phatthavorn, Soil Survey and Soil Resource Research Division, LDD 2. Ms. Preeyarat Chailangka, Policy and Land Use Planning Division, LDD



**The cassava** management practices including tillage practice, nitrogen fertilizer application, cassava harvesting and residue management are the factors in controlling methane (CH<sub>4</sub>) and nitrous oxide (N<sub>2</sub>O) emissions (*Sriphirom et al., 2020; Arunrat et al., 2021*). However, the agricultural land also has ability to remove the GHGs from the atmosphere if there are special management practices for the agricultural area.

# **Soil Organic Carbon (SOC)**



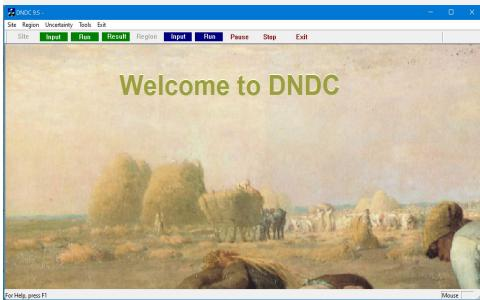
**SOC** is the importance indicator to evaluate sustainable land management in the agricultural area. Therefore, the balance of sequestration and emission processes of carbon is necessary to determine and monitor to set the baseline and compare changes of soil organic carbon stock and GHG emissions in such area.

# **Objectives**

1. Studying and monitoring changes of carbon sequestration and GHG emissions in the cassava cultivation area. 2. Compare content of **carbon** sequestration and **GHG** emissions in different field management practices in the cassava cultivation area. 3. Simulate the long-term (2023-2050) of different scenarios of cassava field management to find the optimal mitigation way to reduce GHG emissions and increase soil organic carbon stock.

# Methodology

#### **Denitrification-Decomposition (DNDC) model**



**DNDC model** is a computer simulation that has been developed for carbon and nitrogen cycling prediction in agroecosystems (*Li et al., 1994*).

#### **Input Parameters**



# **Expected outputs**



- **1. Baseline business** as usual of soil carbon stock and GHG emissions 2023-2050 in the cassava cultivation area.
- 2. The soil carbon stock and GHG emissions 2023-2050 model simulations of different cassava field management practices.
- **3.** The optimal cassava field management option of the sustainable agricultural land management practice.

# Duration and budget




Research duration: 2566 – 2568 (3 years)

# Sub Project : Assessment and monitoring changes of soil fertility by digital soil mapping for Cassava plantations in the Maha Sarakham province

#### **Researchers:**

- 1. Dr. Sasirin Srisomkiew, Land Use Planning and Policy Division, LDD
- 2. Dr. Raviya Thongyon, Soil Resources Survey and Research Division, LDD
- 3. Ms. Kanokwan Chearphan, Research and Development of Biotechnology, Soil and Water Pollution Management Division, LDD



# **The spatial distribution** of **soil fertility** using DSM is the key element for sustainable land management. However, the prediction of soil fertility is not easy because of its complex soil properties and requires soil datasets that are collected by soil surveys to estimate soil fertility indicators (Arrouays et al., 2020).


# **Objectives**

1. To perform a principal component analysis (PCA) to extract an appropriate soil indicator of soil fertility.

2. To create a **digital soil map of soil fertility** using machine learning (ML) model.

3. To verify the soil fertility map by comparing it with the ground truth data.

# **Expected outputs**



**1.** The information on the spatial distribution of soil fertility can be applied for the high yield and healthy growth of cassava in the future.

2. The government and related agencies can utilize the information of soil fertility and cassava productivity to set policy and standard farm management practices for the farmers and improve soil fertility.

3. The DSM technique and knowledge in this study can transfer to other region to make the digital soil maps of entire Thailand.

# **Duration and budget**



Research duration: 2566 – 2568 (3 years)

# Sub Project : Study on changes of soil biodiversity at above and under ground of different soil management in Cassava plantations in the Maha Sarakham province

#### **Researchers:**

1. Dr. Nuanjun Chaba, Soil Biotechnology Division 2. Ms. Panida Preepremmot, Soil Biotechnology Division 3. Dr. Dararat Hotaka, Soil Biotechnology Division

#### **SOILS HOST A QUARTER OF OUR PLANET'S BIODIVERSITY**

of species of fungi

Soil is one of nature's most complex ecosystems: it contains a myriad of organisms which interact and contribute to the global cycles that make all life possible.

#### A typical healthy soil might contain:



50-100 species

of insects







of bacteria & actinomycetes



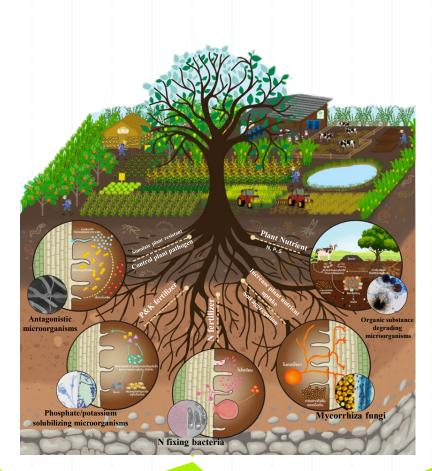
Over 1000 species of invertebrates may be found in 1 m<sup>2</sup> of forest soils.



Biodiversity is essential for food security and nutrition.



26



**Biodiversity properties** of the aboveground and underground soils are essentially involved in the cycle of plant nutrient transformation in the soil, which is the process of decomposition and degradation and as a source of both nutrients and energy of microorganisms and it is also a **source of plant nutrients** in that area.

**Biological properties** is an indicators of soil quality in plant production. (Riches *et al.*, 2013).

This information will be very useful in identifying the ecosystem services availability and guidelines for soil management for sustainability in the future.

# Study on soil biodiversity in Thailand

#### **Research on soil biodiversity**

• Soil microbial diversity in forest, agricultural area and organic farm.

• Soil fauna diversity in forest, agricultural area and organic farm.

Soil microbial activities, biomass and community for plant production in good agricultural practice



#### Utilization of soil biodiversity to : microbial product development

- Research on isolation and selection of beneficial microorganisms for agriculture and environment.
- Research and development on microbial formulation







Biochar



#### 1. Cultivation of yeast, bacteria,

LDD microbial product development



#### LDD microbial product

1. Microbial products for soil improvement, increasing plant nutrients and plant growth hormones

2. Inoculants mixing with carrier



3. Packaging



#### 2. Microbial products for biocontrol

	WQ.14
	and the

**3.** Microbial for environment











# **Objectives**

1. Study and monitoring changes of soil biodiversity at above and under soil surface in Cassava plantation areas. 2. Identify and analyze kind & number of soil biodiversity at above and under soil surface of Cassava plantation areas. 3. Compare kind and number of living organisms and microorganism at above and under soil with different soil management.

4. Evaluate sustainable soil management to **preserve & conserve** soil biodiversity in such research area.

# Methodology

#### Select some of effective microorganisms

Select some of effective microorganisms in saline soil for utilization in soil improvement, restoration or increase soil productivity & plant growth.

# Estimate soil fauna biodiversity

soil fauna on aboveground and in soil surface layer :

- Phylum Arthropoda (articular invertebrates)
- Phylum Nematoda (round worms)
- Phylum Annelida (segmented worms)



#### Estimate soil microbial diversity and activities

- Soil microbial diversity using metagenomic pyrosequencing technique by Novogene Bioinformatics Technology Co., Ltd., China.
- Microbial activities using MicroRespTM technique (Campbell *et al.*, 2003).

# Soil sampling

**Soil biodiversity** 

- Soil samples will collected at a depth of 0 15 cm with different soil management.
- The samples will collected for **3 time periods** (preparing the plot, growing season, and after harvesting).



# Analysis of beneficial microorganisms:

Quantitative analysis of 6 groups: Cellulolytic bacteria, cellulolytic fungi, cellulolytic actinomyces, nitrogen fixating bacteria, phosphate solubilizing bacteria, and phosphate solubilizing fungi



# **Expected outputs**



**1.** The database of soil biodiversity is developed as the base line of each soil managements for further research activities to compare some changes of such data.

**2. This research** will use the guidelines for monitoring of soil biodiversity by **FAO 2021** & **other methods** to full fill the basis necessary data. This methodology should be useful for the future research work.

**3.** Some of sustainable land management of cassava plantation will identify by using such soil biodiversity as the one indicator for consideration.

**4.** Some of selected **effective microorganisms** will identify and study more for utilization in soil improvement and restoration in future especially in sandy and saline soil.

#### **Duration**



Research duration: 3 years

# Thank you

32

# Future Research under the Collaboration between Land Development Department and Asia Hub



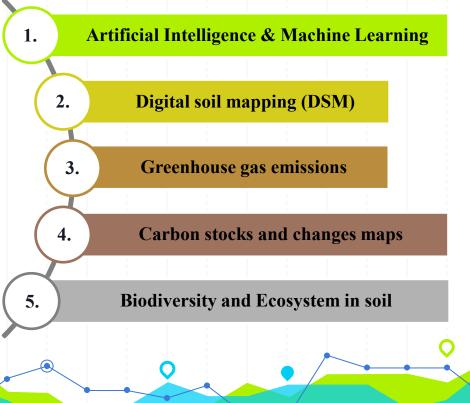
Concept Note : Land Development Department Presenter : Dr. Sasirin Srisomkiew Agricultural Research Officer (Professional Level) Policy and Land Use Planning Division

Date: 7 September 2023

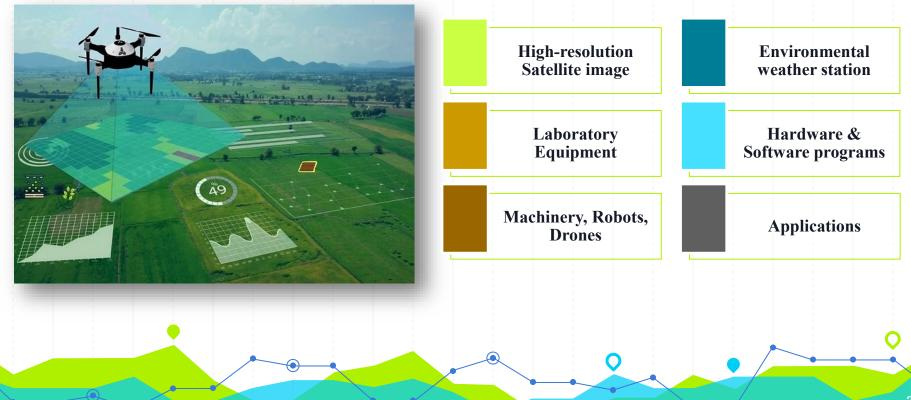
# **Development and Collaboration in the Future**

# **Training/Workshop**





### **Equipment & Technology**





# Conferences





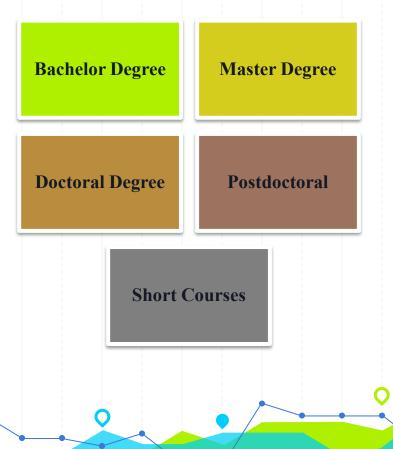
### **Research Collaboration & Networks**





# Scholarship







# Thank you

# **Any questions?**

You can contact me at sasirin.09ldd@gmail.com sasirin@ldd.go.th Tel. +66 612704977